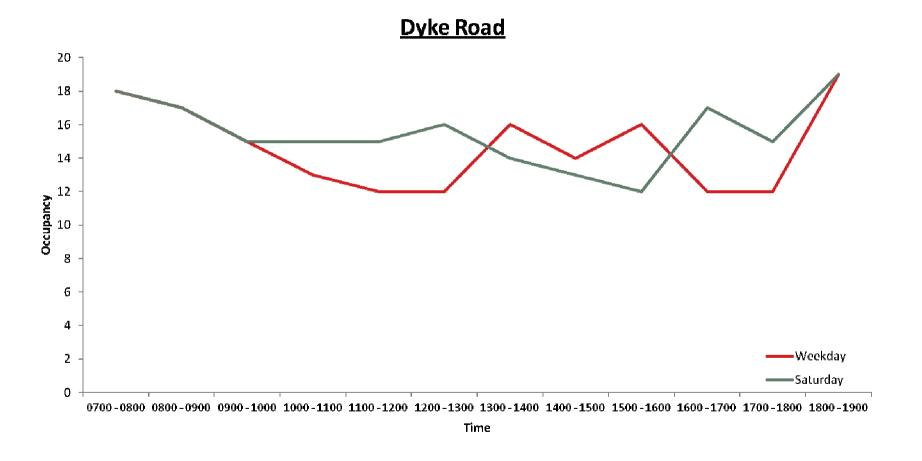
Dyke Road & Surrounds Parking Accumulation Data



Results of parking bay occupancy surveys undertaken on Thursday 12th September and Saturday 14th September.

Dyke Road



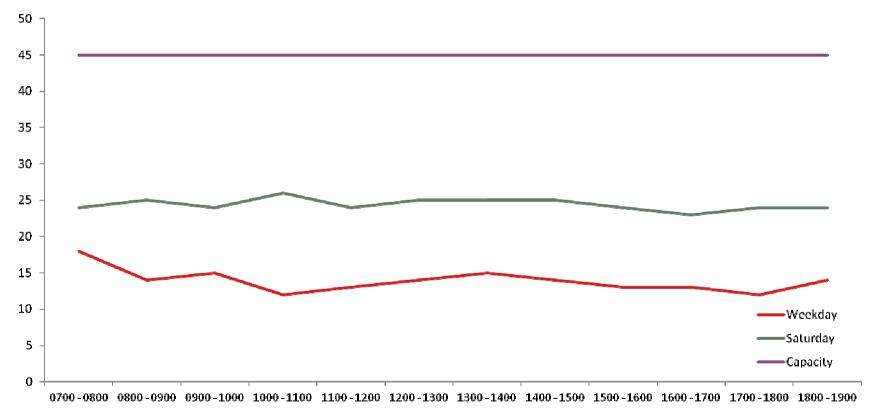




Port Hall Road



Port Hall Road

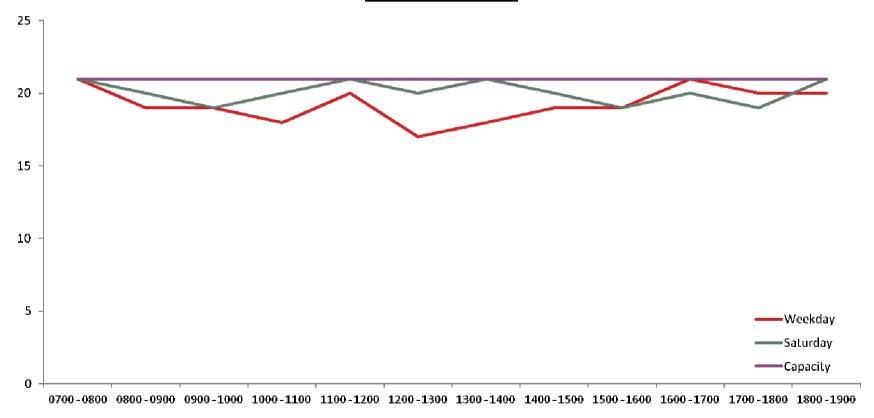




Port Hall Street



Port Hall Street

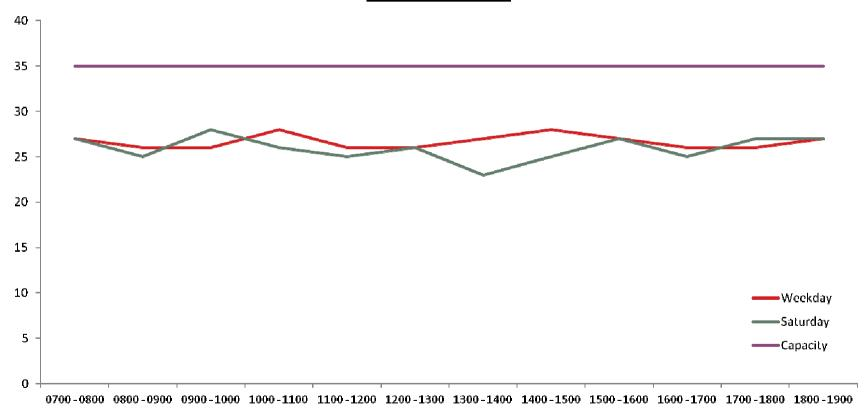




Port Hall Place



Port Hall Place





Port Hall Avenue



Port Hall Avenue

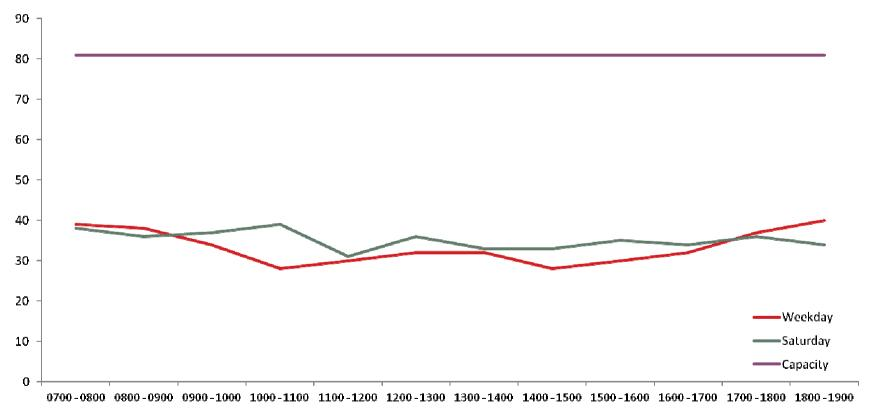




Chatsworth Road



Chatsworth Road

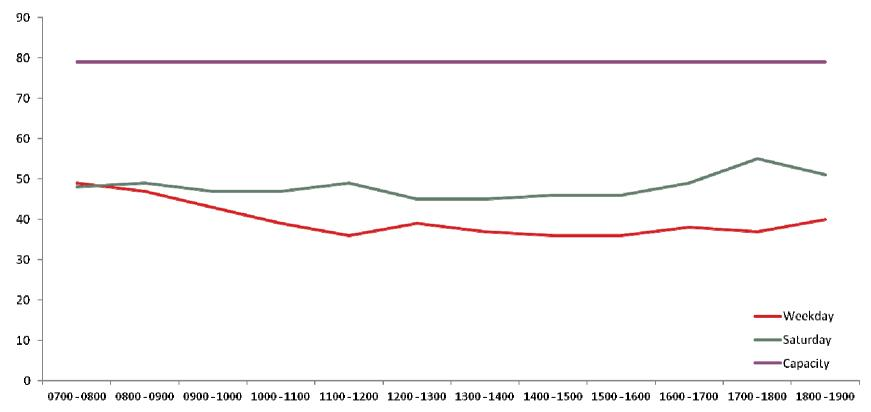




Stafford Road



Stafford Road

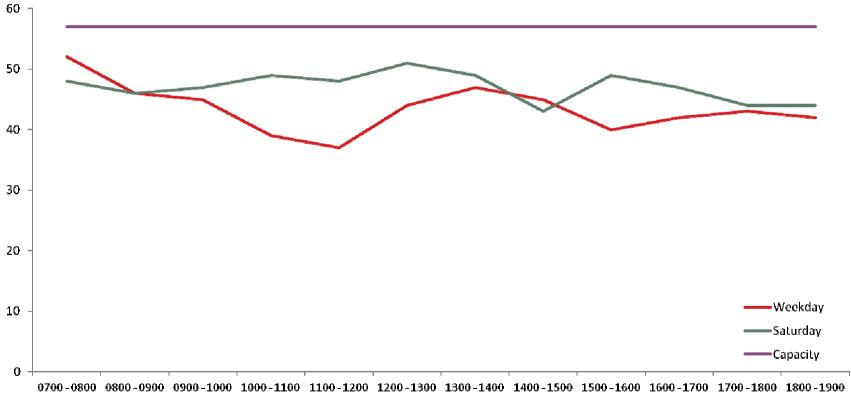




Exeter Street



Exeter Street





Coventry Street



Coventry Street

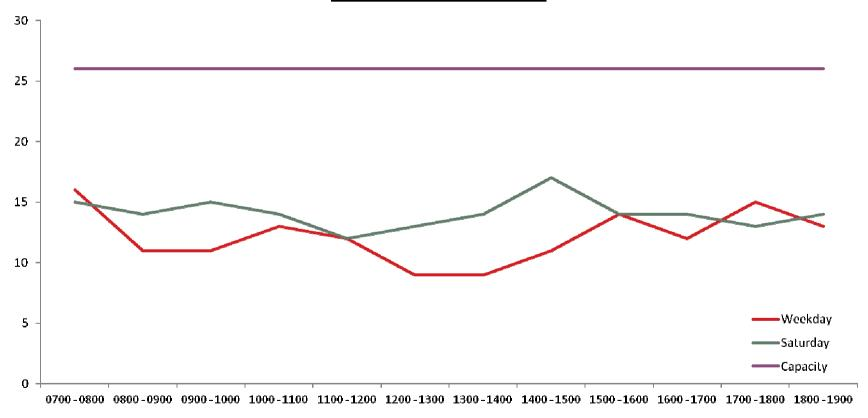




Upper Hamilton Road



Upper Hamilton Road

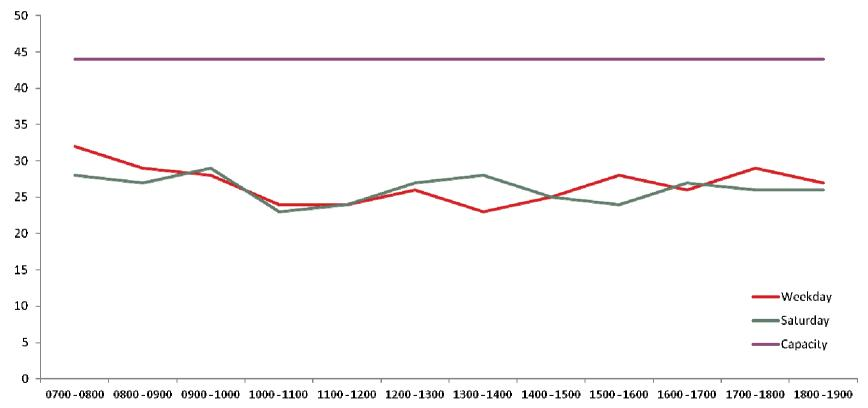




Buxton Road



Buxton Road

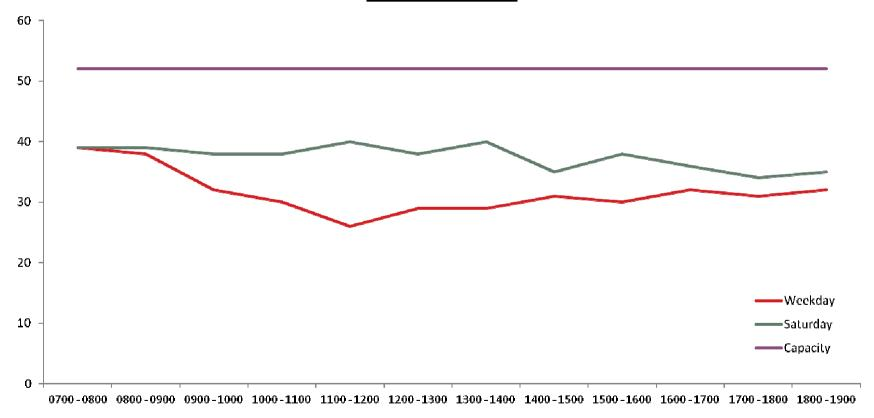




Lancaster Road



Lancaster Road





Highdown Road



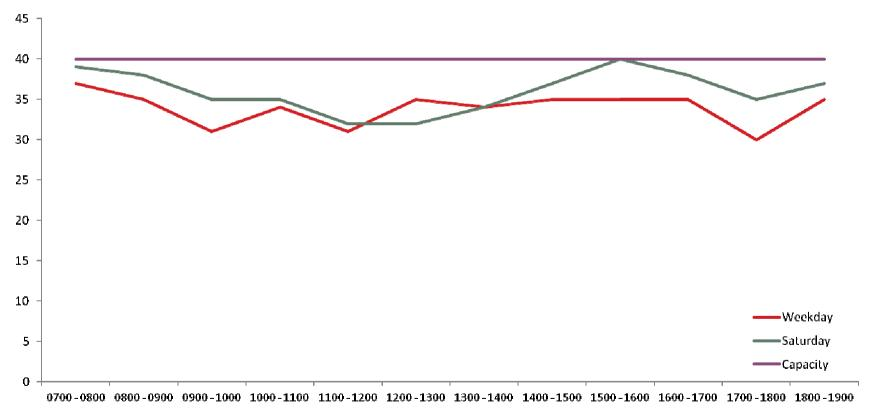
Highdown Road 120 -100 80 60 40 20 ----Saturday —Capacity 0 0700 - 0800 0800 - 0900 0900 - 1000 1000 - 1100 1100 - 1200 1200 - 1300 1300 - 1400 1400 - 1500 1500 - 1600 1600 - 1700 1700 - 1800 1800 - 1900



Cissbury Road



Cissbury Road





Chanctonbury Road



Chanctonbury Road

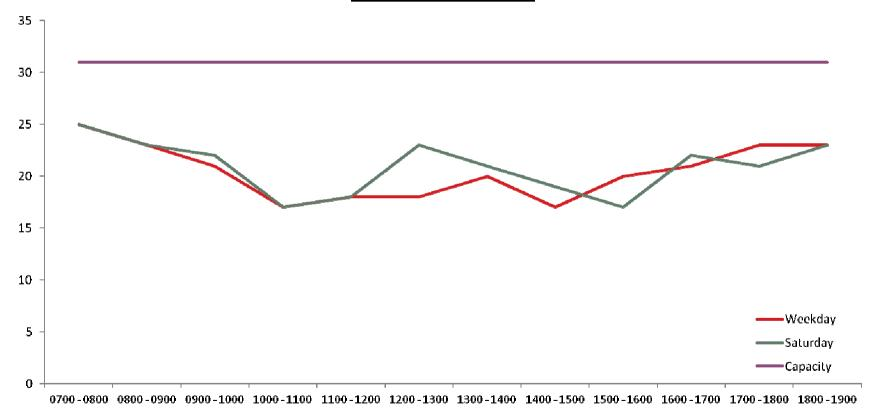




Wolstonbury Road



Wolstonbury Road





Caburn Road



Caburn Road



